

325 AYER ROAD

HARVARD, MA

FOR LEASE | 85,762 SF FLEX BUILDING ON 4.74 ACRES

- 744 4,396 SF Industrial/Flex Units Available
- Located close to the Route 2/Route 495 Interchange





PROPERTY DESCRIPTION

85,762 SF Flex Building on 4.74 Acres | 12,341 SF Available: Subdividable

PROPERTY HIGHLIGHTS

• Subdividable: 744-4,396 SF Units

• 1.4 Miles to Route 2

AVAILABLE UNITS	SIZES
B-110C: (MEZZANINE)	744 SF
B-201: (MEZZANINE)	932 SF
B-110C: (GROUND FLOOR)	1,175 SF
B-108:	1,732 SF
A-121/122:	3,362 SF
C-102/106R:	4,396 SF

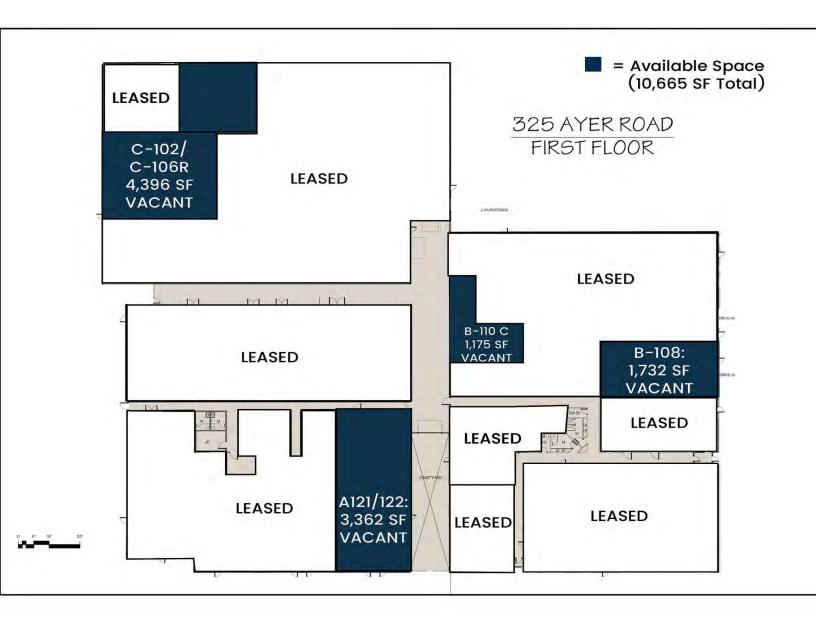
OFFERING SUMMARY

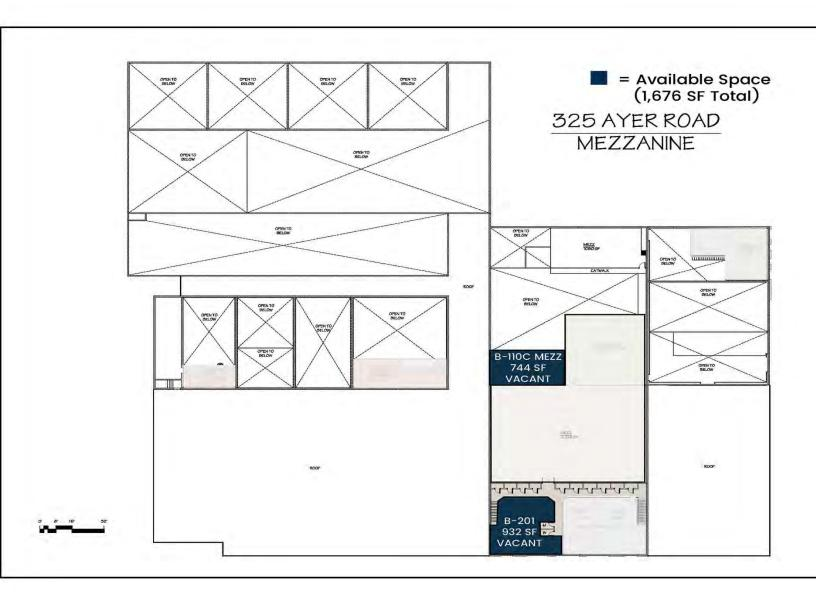
Available SF:	12,341 SF
Lot Size:	4.74 Acres
Building Size:	85,762 SF
Lease Rate:	MARKET

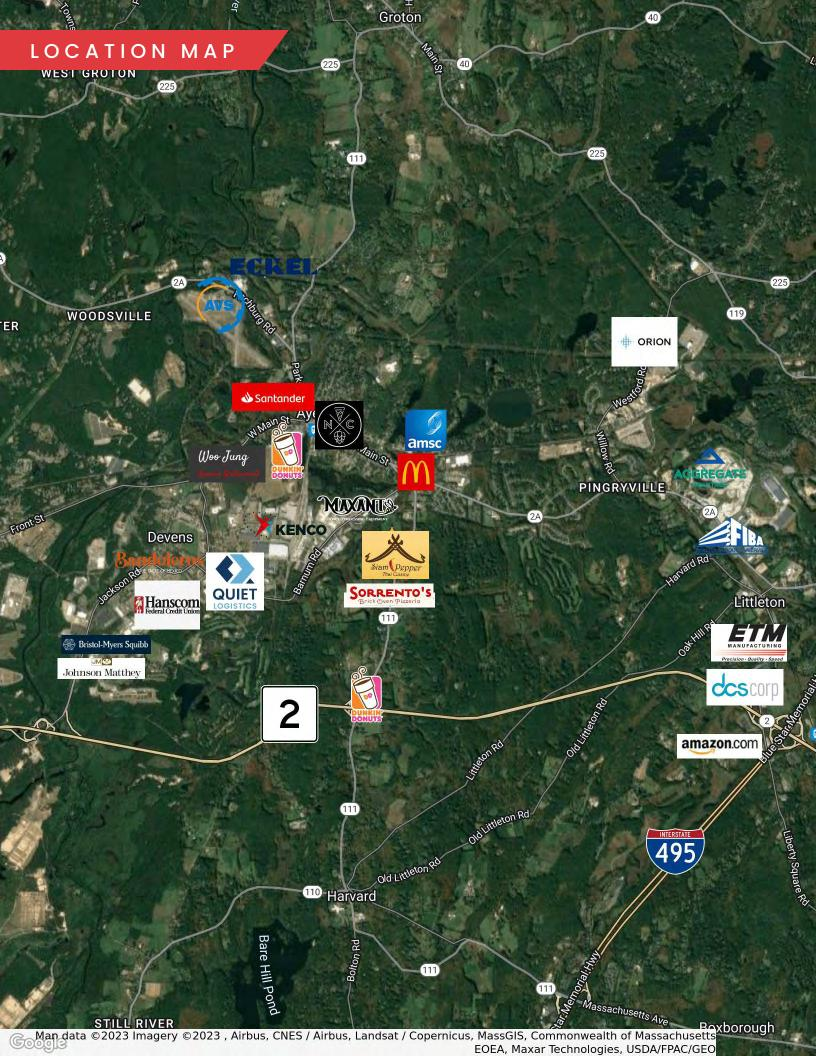
DEMOGRAPHICS	3 MILES	5 MILES	10 MILES
Total Households	5,307	13,148	75,994
Total Population	13,675	35,539	197,632
Average HH Income	\$127,654	\$135,581	\$129,394











325 AYER ROAD

HARVARD, MA

FOR LEASE | 85,762 SF FLEX BUILDING ON 4.74 ACRES

NICHOLAS STUBBLEBINE 978.202.0167 nick@stubblebinecompany.com JAMES STUBBLEBINE 617.592.3388 james@stubblebinecompany.com DAVID STUBBLEBINE 617.592.3391 david@stubblebinecompany.com

We obtained the information above from sources we believe to be reliable. However, we have not verified its accuracy and make no guarantee, warranty or representation about it. It is submitted subject to the possibility of errors, omissions, change of price, rental or other conditions, prior sale, lease or financing, or withdrawal without notice. We include projections, opinions, assumptions or estimates for example only, and they may not represent current or future performance of the property. You and your tax and legal advisors should conduct your own investigation of the property and transaction.

